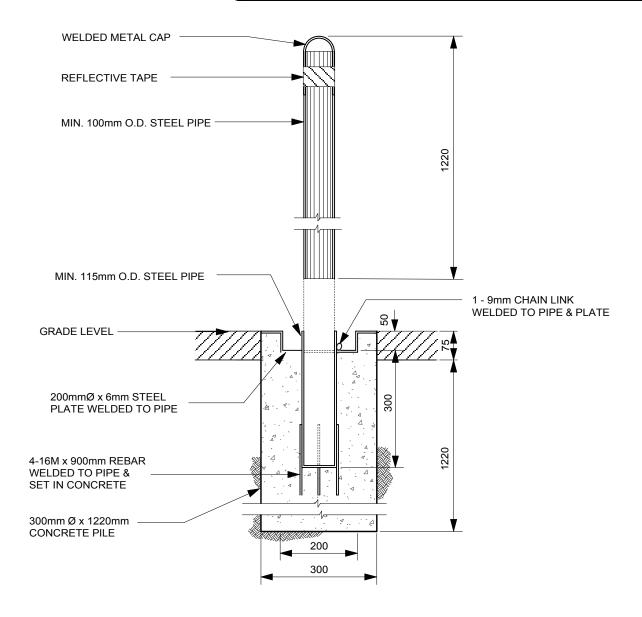
Drawing Title:

BOLLARD

REMOVABLE STEEL

Drawing No:

SCD-105C



REMOVABLE STEEL BOLLARD

NOTE:

PRIMED WITH RUSTOLEUM No. 769. PAINT WITH SAPOLIN BLACK WROUGHT FINISH ALL DIMENSIONS IN MILLIMETRES

DIMENSIONS SHOWN ARE IN MILLIMETRES UNLESS OTHERWISE SPECIFIED

REVISION: 2

DATE: December 20, 2012

SCALE: N.T.S DRAWN BY: SP The City of Winnipeg

Planning, Property and Development Department

Planning and Land Use Division



Notes: 1. Install fence members square, plumb, level & true. 2. Backfill limestone in 150 mm lifts, tamp ea. lift thoroughly. 3. Posts to follow natural contour of land except for small undulations that would reduce aesthetic appearance of finished project. 4. Treat cuts and damages to timber surface in field w/ suitable preservative for outdoor use. 5. A combination of brown and green PT timber will not be accepted, unless approved in writing by Contract Administrator. 6. Surplus material to be legally dispose of off site.

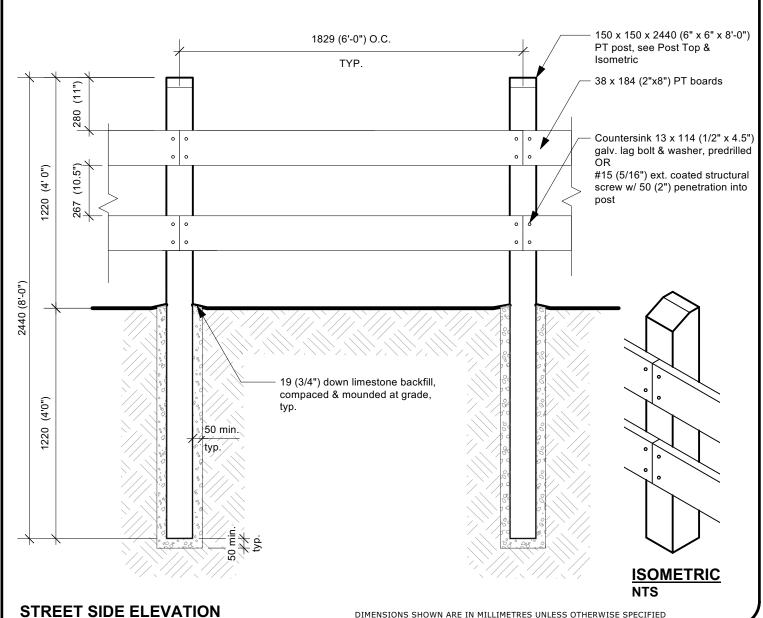
Drawing Title:

POST AND WOOD FENCING

Drawing No:

SCD-105F





NTS

REVISION: 3

DATE: May 3/21 SCALE: N.T.S DRAWN BY: IM/LL

The City of Winnipeg Planning, Property and Development Department

Planning and Land Use Division



MATERIALS

COMPOSITE SLATS:

- 89mm x 89mm COMPOSITE **BOARDS**
- CEDAR TONE FINISH

Drawing Title:

TACHE BENCH COMPOSITE WITH ARMS Surface Mount

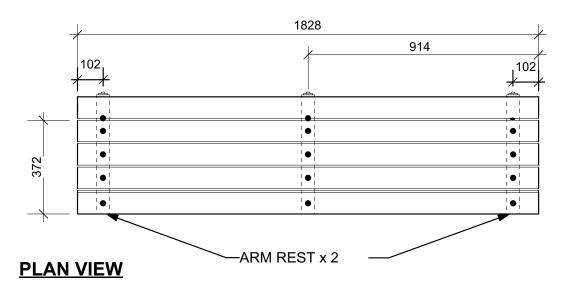
Drawing No:

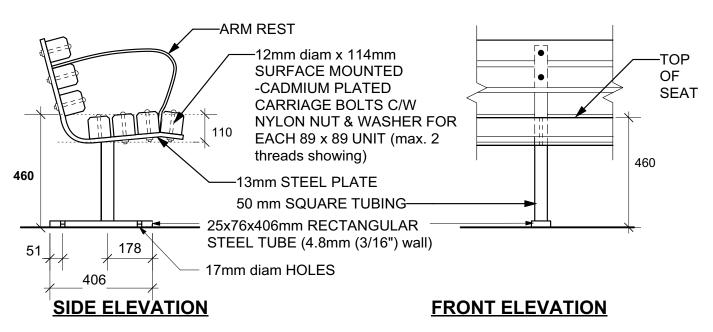
SCD-121E

METAL OPTIONS:

- GALVANIZED - Product # 52501071GLV

Anchor bench to concrete foundation using expansion bolts (not included)





DIMENSIONS SHOWN ARE IN MILLIMETRES UNLESS OTHERWISE SPECIFIED

REVISION:

August 06, 2020 DATE:

NTS SCALE: GΖ DRAWN BY:

The City of Winnipeg

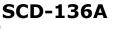
Planning, Property and Development Department Planning and Land Use Division

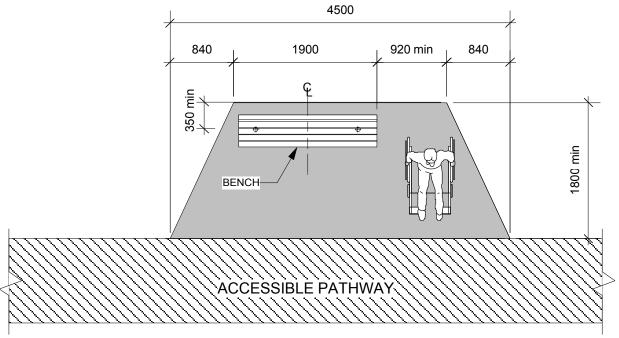


Drawing Title:

Drawing No:

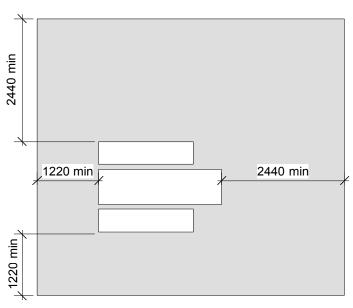
ACCESSIBLE BENCH NODE & PICNIC TABLE LAYOUT





ACCESSIBLE BENCH NODE DETAIL

NTS



ACCESSIBLE PICNIC TABLE MUST BE ADJACENT TO AN ACCESSIBLE PATHWAY

PLAN VIEW OF PICNIC TABLE ON GRAVEL BASE

NTS

DIMENSIONS SHOWN ARE IN MILLIMETRES UNLESS OTHERWISE SPECIFIED

REVISION: 2

DATE: December 20, 2012

SCALE: NTS DRAWN BY: SP

The City of Winnipeg

Planning, Property and Development Department

Planning and Land Use Division

